

QUARTERLY SALES REPORT

DEAGON

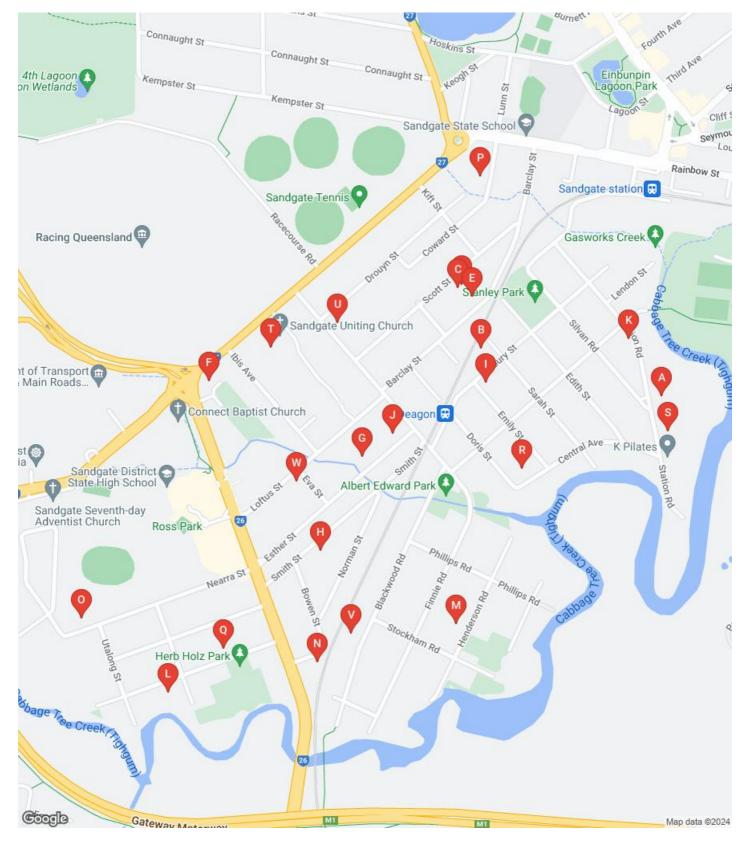
APR-JUN 2023

MICK O'KEEFE

0434 413 454



Sales Map



Prepared on 29/01/2024 by Mick O'Keefe, 0434 413 454 at atrealty - Mick O'Keefe. © Property Data Solutions Pty Ltd 2024 (pricefinder.com.au)

The materials are provided as an information source only. © The State of Queensland (Department of Natural Resources, Mines and Energy) January/2024. Based on or contains data provided by the State of Queensland (Department of Natural Resources, Mines and Energy) January/2024. Based on or contains data provided by the State of Queensland (Department of Natural Resources, Mines and Energy) 2024. In consideration of the State permitting use of this data you acknowledge and agree that the State gives no warranty in relation to the data (including accuracy, reliability, completeness, currency or suitability) and accepts no liability (including without limitation, liability in negligence) for any loss, damage or costs (including consequential damage) relating to any use of the data. Data must not be used for direct marketing or be used in breach of the privacy laws; more information at www.propertydatacodeofconduct.com.au.



Sales Search Report - Image Report

Search Criteria		Search S	ummary	Records: 24
Locality: DEAGON Postcode: 4017		Price	Days	Area
	Lowest	\$ 180,000	3	55 m²
Sale Date: 01/04/2023 to 30/06/2023	Highest	\$ 1,100,000	234	1,012 m²
Sale Price: Any	Average	\$ 752,803	67	565 m²
Land Size: Any Attributes:Any Property Type: House, Unit, Vacant Land	Median	\$ 820,000	24	480 m²
88 STATION RD, DEAGON, QLD 4017	UBD R	ef: Brisbane - 110 Q8	3 📇 3 🤅	- 1 🗁 4
Property Type: House Area: 1,007 m ² Area \$/m2: \$775 RPD: L250 RP68122 Features:	Sale Last F	Price: \$780,000 (Date: 28/06/2023 Price: Under Con ⁻ Price: Auction (Ur	Days to Sel tract (Under	-
🧟 3 SARAH ST, DEAGON, QLD 4017	UBD R	Ref: Brisbane - 110 P7	7 📇 4 🤅	2 🔂 2
Property Type: House Area: 420 m ² Area \$/m2: \$2,012 RPD: L34 RP29235 Features: STUDY, BUILT IN ROBE SECURE PARKING	Sale Last F First	Price: \$845,000 (i Date: 27/06/2023 Price: Early \$800, Price: Early \$800, , IMPROVEMENT	Days to Sel ,000 (Under (Chg %: Chg %:
🧟 40 SCOTT ST, DEAGON, QLD 4017	UBD R	ef: Brisbane - 110 N7	7 📇 4 🤤	3 🔂 2
Property Type: House Area: 405 m ² Area \$/m2: \$1,111 RPD: L93 RP29224 Features:			Days to Sel	I: N/A Chg %: Chg %:
🧟 38 SCOTT ST, DEAGON, QLD 4017	UBD R	ef: Brisbane - 110 N7	7 🖴 - 🤅	- 🛱 -
Property Type: House Area: 810 m ² Area \$/m2: \$1,111 RPD: L94-95 RP29224			Days to Sel	Chg %: Chg %:
Features:				P

Prepared on 29/01/2024 by Mick O'Keefe, 0434 413 454 at atrealty - Mick O'Keefe. © Property Data Solutions Pty Ltd 2024 (pricefinder.com.au)

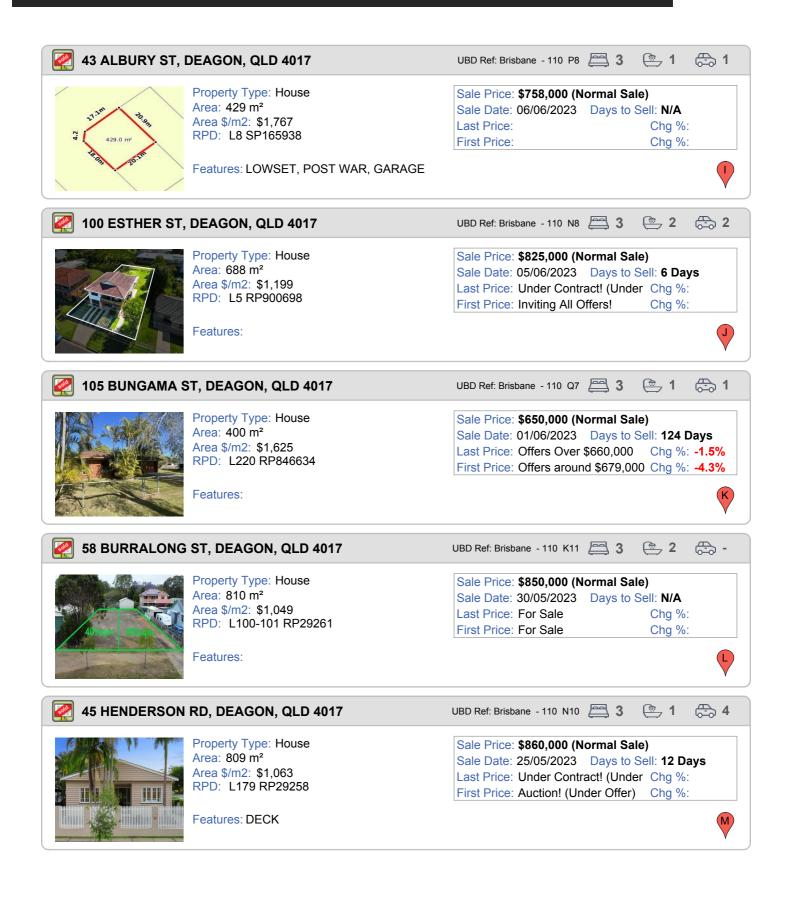
The materials are provided as an information source only. © The State of Queensland (Department of Natural Resources, Mines and Energy) January/2024. Based on or contains data provided by the State of Queensland (Department of Natural Resources, Mines and Energy) 2024. In consideration of the State permitting use of this data you acknowledge and agree that the State gives no warranty in relation to the data (including accuracy, reliability, completeness, currency or suitability) and accepts no liability (including without limitation, liability in negligence) for any loss, damage or costs (including consequential damage) relating to any use of the data. Data must not be used for direct marketing or be used in breach of the privacy laws; more information at www.propertydatacodeofconduct.com.au.



79 BARCLAY ST,	, DEAGON, QLD 4017	UBD Ref: Brisbane - 110 N7 🧮 - 🕀 -
	Property Type: House Area: 810 m ² Area \$/m2: \$864 RPD: L141-142 RP29224 Features:	Sale Price: \$700,000 (Normal Sale) Sale Date: 25/06/2023 Days to Sell: N/A Last Price: Chg %: First Price: Chg %:
🙋 156 BOARD ST, I	DEAGON, QLD 4017	UBD Ref: Brisbane - 110 L8 📇 2 🗁 1 🔂 2
	Property Type: House Area: 405 m ² Area \$/m2: \$1,259 RPD: L4 RP42455 Features:	Sale Price: \$509,779 (Normal Sale) Sale Date: 15/06/2023 Days to Sell: 159 Days Last Price: Under Offer (Under Chg %: First Price: Auction (Under Offer) Chg %:
👰 85 LOFTUS ST, D	DEAGON, QLD 4017	UBD Ref: Brisbane - 110 M8 📇 - 🕀 -
Biggine o m	Property Type: Vacant Land Area: 504 m ² Area \$/m2: \$1,111 RPD: L28 SP325553 Features:	Sale Price:\$560,000 (Normal Sale)Sale Date:13/06/2023 Days to Sell:Last Price:Chg %:First Price:Chg %:
80 ESTHER ST, D	DEAGON, QLD 4017	UBD Ref: Brisbane - 110 M9 📇 4 🗁 1 🔂 2
	Property Type: House Area: 1,012 m ² Area \$/m2: \$805 RPD: L10 RP29254 Features: HIGHSET, BRICK AND TILE, POST V ENTERTAINMENT AREA	Sale Price: \$815,000 (Normal Sale)Sale Date: 09/06/2023 Days to Sell: 4 DaysLast Price: \$785,000 Chg %:First Price: \$785,000 (Under Offer) Chg %:VAR, GARAGE, AIR CONDITIONED,
👰 31 SMITH ST, DE	AGON, QLD 4017	UBD Ref: Brisbane - 110 M10 🧮 3 🗁 2 🖧 2
	Property Type: House Area: 405 m ² Area \$/m2: \$1,667 RPD: L68 RP29257 Features:	Sale Price: \$675,000 (Normal Sale) Sale Date: 08/06/2023 Days to Sell: N/A Last Price: For Sale Chg %: First Price: For Sale Chg %:

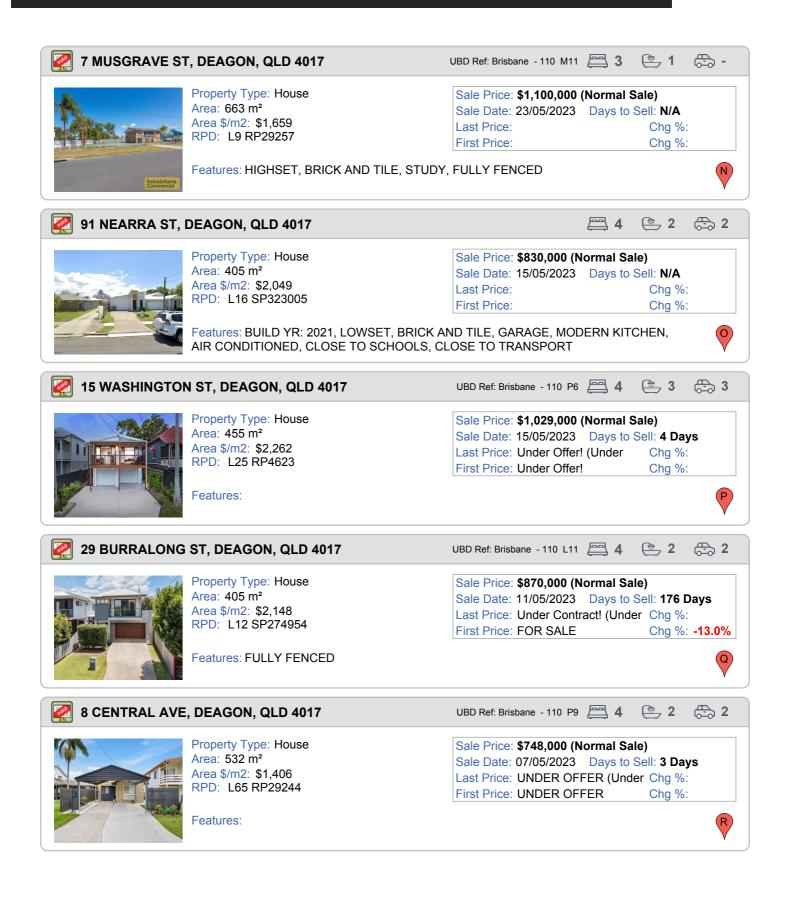
The materials are provided as an information source only. © The State of Queensland (Department of Natural Resources, Mines and Energy) January/2024. Based on or contains data provided by the State of Queensland (Department of Natural Resources, Mines and Energy) 2024. In consideration of the State permitting use of this data you acknowledge and agree that the State gives no warranty in relation to the data (including accuracy, reliability, completeness, currency or suitability) and accepts no liability (including without limitation, liability in negligence) for any loss, damage or costs (including consequential damage) relating to any use of the data. Data must not be used for direct marketing or be used in breach of the privacy laws; more information at www.propertydatacodeofconduct.com.au.





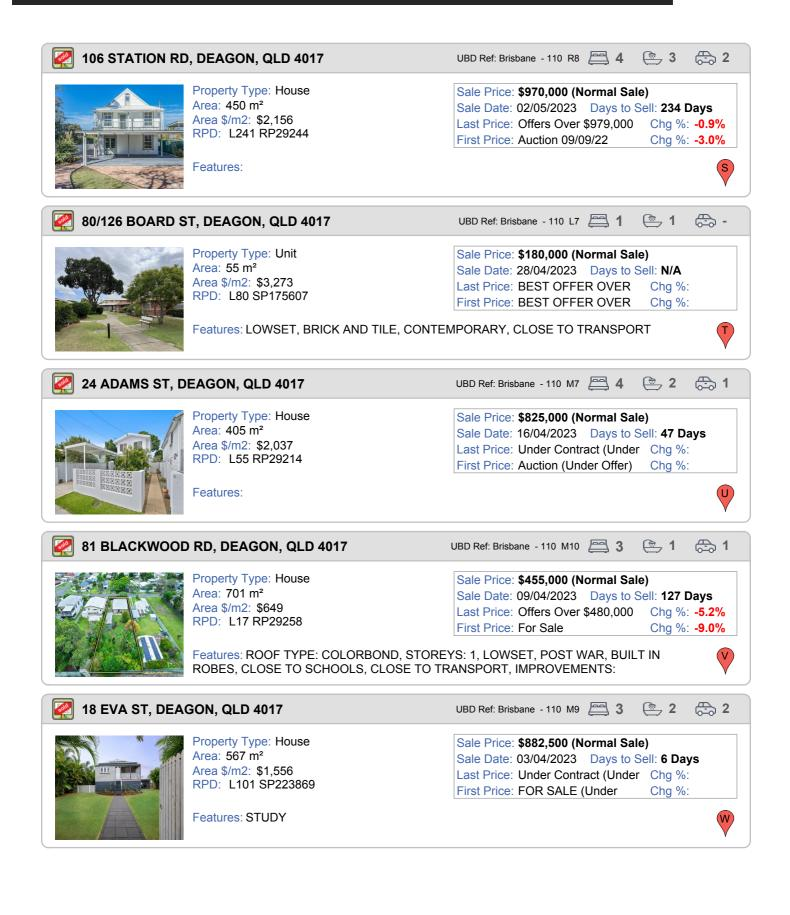
The materials are provided as an information source only. © The State of Queensland (Department of Natural Resources, Mines and Energy) January/2024. Based on or contains data provided by the State of Queensland (Department of Natural Resources, Mines and Energy) 2024. In consideration of the State permitting use of this data you acknowledge and agree that the State gives no warranty in relation to the data (including accuracy, reliability, completeness, currency or suitability) and accepts no liability (including without limitation, liability in negligence) for any loss, damage or costs (including consequential damage) relating to any use of the data. Data must not be used for direct marketing or be used in breach of the privacy laws; more information at www.propertydatacodeofconduct.com.au.





The materials are provided as an information source only. © The State of Queensland (Department of Natural Resources, Mines and Energy) January/2024. Based on or contains data provided by the State of Queensland (Department of Natural Resources, Mines and Energy) January/2024. Based on or contains data provided by the State of Queensland (Department of Natural Resources, Mines and Energy) 2024. In consideration of the State permitting use of this data you acknowledge and agree that the State gives no warranty in relation to the data (including accuracy, reliability, completeness, currency or suitability) and accepts no liability (including without limitation, liability in negligence) for any loss, damage or costs (including consequential damage) relating to any use of the data. Data must not be used for direct marketing or be used in breach of the privacy laws; more information at www.propertydatacodeofconduct.com.au.





The materials are provided as an information source only. © The State of Queensland (Department of Natural Resources, Mines and Energy) January/2024. Based on or contains data provided by the State of Queensland (Department of Natural Resources, Mines and Energy) January/2024. Based on or contains data provided by the State of Queensland (Department of Natural Resources, Mines and Energy) 2024. In consideration of the State permitting use of this data you acknowledge and agree that the State gives no warranty in relation to the data (including accuracy, reliability, completeness, currency or suitability) and accepts no liability (including without limitation, liability in negligence) for any loss, damage or costs (including consequential damage) relating to any use of the data. Data must not be used for direct marketing or be used in breach of the privacy laws; more information at www.propertydatacodeofconduct.com.au.